Barfoot & Thompson Mar Barfoot & Thompson Mar 871 New North Road Mount Albert AUCKLAND 1025	Other Marken Noise       Auccident of the sease on obtained by or on behalf of the sease only. Neither Barfoot & Thompson their and rely on behalf of the sease
Applicant	Barfoot & Thompson Mt Albert
LIM address	1/59 Marne Road Papakura Auckland 2110
Application number	8270583258
Customer Reference	
Date issued	10-Mar-2025
Legal Description	Prin Unit A DP 82509, AU 3 DP 82509, AU 4 DP 82509
Certificates of title	NA39A/589

## Disclaimer

This Land Information Memorandum (LIM) has been prepared for the applicant for the purpose of section 44A of the Local Government Official Information and Meetings Act 1987.

The LIM includes information which:

- Must be included pursuant to section 44A of the Local Government Official Information and Meetings Act 1987
- · Council at its discretion considers should be included because it relates to land
- · Is considered to be relevant and reliable

This LIM does not include other information:

- · Held by council that is not required to be included
- · Relating to the land which is unknown to the council
- · Held by other organisations which also hold land information

Council has not carried out an inspection of the land and/or buildings for the purpose of preparing this LIM. Council records may not show illegal or unauthorised building or works on the land.

The applicant is solely responsible for ensuring that the land or any building on the land is suitable for a particular purpose and for sourcing other information held by the council or other bodies. In addition, the applicant should check the Certificate of Title as it might also contain obligations relating to the land.

The text and attachments of this document should be considered together.

This Land Information Memorandum is valid as at the date of issue only.

## s44A(2)(a) Information identifying any special feature or characteristics of the land

This information should not be regarded as a full analysis of the site features of this land, as there may be features that the Council is unaware of. The applicant is solely responsible for ensuring that the land is suitable for a particular purpose including development.

## Site Contamination

No land contamination data are available in Council's regulatory records.

### Wind Zones

Wind Zone(s) for this property: Medium wind speed of 37 m/s

The wind zones are based on wind speed data specific to all building sites as outlined in NZS 3604:2011. Other factors such as topographic classes, site exposure and ground roughness determine the actual wind bracing demands and bracing elements required for the building. For further information refer to NZS 3604:2011 Section 5 — Bracing Design

## Soil Issues

Soil issues recorded. The land may not be suitable for particular development or land use purposes. A soil report may be required to/must be submitted with any building and/or resource consent application.

If any soil information/reports have been prepared in relation to this property, they will be available in the property file. Please order a property file online

https://www.aucklandcouncil.govt.nz/buying-property/order-property-report/Pages/order-property-file.aspx

### Flooding

This statement entitled "Flooding" appears on all LIMs.

Known flooding information is displayed on the map attached to this LIM entitled "Special Land Features – Natural Hazards - Flooding".

The information shown in the "Special Land Features - Natural Hazards - Flooding" map is also shown on the Auckland Council online map viewer (Geomaps), at <u>www.aucklandcouncil.govt.nz</u>, which is updated from time to time.

Any proposed development may require a flooding assessment to be provided by the applicant.

The absence of flooding on the "Special Land Features - Natural Hazards - Flooding" map does not exclude the possibility of the site flooding, particularly from Overland Flow Paths which may be on other properties.

For further details please check Flood Viewer

## Exposure Zones

New Zealand Standard 3604:2011E classifies all properties in New Zealand into zones based on environmental features including wind, earthquake, snow load and exposure. These zones are relevant to building requirements, such as strength of buildings, materials that should be used and maintenance.

All building sites are classified as being in Exposure Zones Extreme Sea Spray, B, C, or D, depending on the severity of exposure to wind driven salt.

This property is classified as: Unknown or Unassessed Corrosion Zone

Unknown or unassessed - No known information is available relating to these sites. Recommended that specific sites and/or product designed and to consult suppliers information for specific durability requirements.

## **Coastal Erosion**

This explanation appears on all LIMs, not just sites that may be susceptible to coastal erosion.

The map entitled "Natural Hazards - Coastal Erosion" shows information on potential coastal erosion and resulting land instability, if any, in relation to this site.

Coastal erosion is the wearing away of land due to coastal processes such as waves and currents. Coastal instability is the movement of land (typically as a landslide) resulting from the loss of support caused by coastal erosion.

Where applicable, the map shows lines that indicate areas susceptible to coastal instability and erosion (ASCIE) within the next 100 years. The lines do not show the future position of the coast. Rather, they show the landward edge of the area that might become unstable as a result of coastal erosion. The area between this line and the sea is considered to be potentially susceptible to erosion, or instability caused by erosion.

The lines represent three timescales, and take into account projected sea level rise based on carbon emission scenarios known as representative concentration pathways (RCP):

- 2050 (0.28 m of sea level rise; RCP 8.5)
- 2080 (0.55 m of sea level rise; RCP 8.5)
- 2130 (1.18 m of sea level rise; RCP 8.5)
- 2130 (1.52 m of sea level rise; RCP 8.5+)

The RCP projections are from the Intergovernmental Panel on Climate Change fifth assessment report (2015), and the related sea level rise values align with Ministry for the Environment Coastal Hazards and Climate Change Guidance for Local Government (2017).

The lines are based on data from a regional study ("Predicting Auckland's Exposure to Coastal Instability and Erosion", available on the Council website). The lines may not take into account local variability, and are not intended for site-specific use.

Development on sites affected by potential coastal erosion may be subject to Auckland Unitary Plan activity controls and may require a detailed coastal hazard assessment report to be completed by a qualified expert.

## s44A(2)(b) Information on private and public stormwater and sewerage drains

Information on private and public stormwater and sewerage drains is shown on the **<u>underground services</u> <u>map</u>** attached.

Note: Private drainage is the responsibility of the land owner up to and including the point of connection to the public sewer or drain.

# s44(2)(ba) Information notified to Council by a drinking water supplier under Section 69ZH of the Health Act 1956

Prospective purchasers should be aware of other drinking water systems connected to this property. There may also be private drinking water supply systems such as rainwater tanks or private water bores. You are advised to clarify the drinking water supply with the current landowner.

No Information has been notified to Council.

## s44A(2)(bb) Information Council holds regarding drinking water supply to the land

## Papakura:

There are no local authority water or wastewater rates as the provision of water and wastewater (sewerage) services within Papakura District are undertaken by Veolia Water under the terms of a long term Franchise Agreement. Veolia Water are responsible for delivery of all such services and the land owner or tenant may be required to enter into a customer supply contract to cover payment for such services. Please contact Veolia Water (09) 295 0515.

Some properties in the Ardmore area are reticulated by a privately operated water and sewerage system. The provision of these services is not included in Council rates. Any enquiries relating to water and sewerage, including charges, for properties in the Ardmore area not serviced by Veolia Water, should be made to Ardmore Utilities (09) 298 9544.

s44A(2)(c) Information relating to any rates owing in relation	to the land
Billing Number/ Rate Account:	12343434357
Rates levied for the Year 2024/2025 :	\$1,954.95
Total rates to clear for the current year (including any arrears and postponed rates):	\$488.70

The rates figures are provided as at 8 a.m. 10/03/2025. It is strongly advised these are not used for settlement purposes.

s44A(2)(d) Consents, Certificates, Notices, Orders or Requisitions affecting the land or any buildings on the land(da) the information required to be provided to a territorial authority under section 362T(2) of the Building Act 2004:s44A and (2)(e) Information concerning any Certificate issued by a Building Certifier pursuant to the Building Act 1991 or the Building Act 2004

Note: if the land is part of a cross lease title or unit title, consents and permits for the other flats or units may be included in this LIM. If the land has been subdivided there may be consents and permits included that relate to the original property.

It is recommended that the full property file is viewed and compared with the actual building and activities on the land to identify any illegal or unauthorised building works or activities.

### Financial / development contributions

Financial and development contributions are relevant for recently subdivided land, vacant lots, new residential unit(s) or where there is further development of a site. If any financial or development contribution

has not been paid, Council can recover outstanding amount(s) from a subsequent owner of the land.

Please note that financial contributions and development contributions may be paid in land, cash or a combination of these. The form of payment of contributions may be subject to negotiation but final discretion remains with the Council.

## **Resource Management**

## Planning

There are **NO** Planning resource consents recorded.

## Subdivisions

4/59 Marne Road Papakura Auckland 2110

Application No.	Description	Decision	Decision Date
PDC2312	Subdivision completion cert ((s)224C) Subdivision - 223/224(f) Certification	Approved	
PDC2261	Subdivision Consent Subdivision - Unit Title Amendment	Granted	08/01/1997

## **Engineering Approvals**

There are **NO** Engineering approvals recorded.

If there are any conditions, please refer to the Property File. The applicant should satisfy themselves as to whether all conditions of resource consents for this property have been met. To obtain Resource Consent documents a Property File will need to be requested <u>How to order a property file (aucklandcouncil.govt.nz)</u>

## **Further Information**

The Council may hold additional information for this property, for example concerning resource consents for discharges to air, land or water issued by the former Auckland Regional Council prior to 1 November 2010. If you would like Auckland Council to search for this type of information, please contact us.

## Building

59 Marne Road Papakura Auckland

Application No.	Description	Issue Date	Status
B/2013/11964	Household drainage and septic tank	12/10/1955	Issued (See Note 1)
B/2013/11955	Add Plumbing for New W.C.	26/04/1956	Issued (See Note 1)
B/2013/11961	Add to drainage for new W C	26/04/1956	Issued (See Note 1)

Application No.	Description	Issue Date	Status
B/2013/11975	Erect a new W.C	26/04/1956	Issued (See Note 1)
B/2013/11957	Additional drainage	15/05/1956	Issued (See Note 1)
B/2013/11958	W C Installation	14/09/1956	Issued (See Note 1)
B/2013/11952	Household Plumbing	03/07/1958	Issued (See Note 1)
B/2013/11954	Household Drainage	03/07/1958	Issued (See Note 1)
B/2013/11968	Connect existing house drain to sewer	08/05/1975	Issued (See Note 1)
B/2013/11974	Re-erect existing dwelling and erect 3 units	01/06/1976	Issued (See Note 1)

Note	Description
1	Permit issued prior to the Building Act 1991 taking effect. Code Compliance Certificates (CCC) were not required.

Please note that prior to the Building Act 1991; Councils were not required to maintain full records of building consents [etc] issued under the Building Act. While Auckland Council has always endeavoured to maintain full records of pre-Building Act 1991 matters, not all records for this period have survived and in other cases where building work is documented, information may be incomplete. Council does not accept responsibility for any omission.

It is recommended that the Council property file is viewed and compared with the actual building and activities on site to identify any illegal or unauthorised building works or activities.

## **Compliance Schedules (Building Warrant of Fitness)**

The Council has no record of a Compliance Schedule for this property/building.

If it is evident that any specified systems such as lifts or commercial fire alarms are present in the building, the owner must ensure there is a current compliance schedule or building warrant of fitness.

## Swimming/Spa Pool Barriers

The Council has no record of a swimming pool or spa pool being registered on this property. Swimming pools and spa pools must have a barrier that complies with the Building Act 2004.

Pool barrier information is available for viewing at http://www.aucklandcouncil.govt.nz

There are NO current licences recorded

s44A(2)(ea) Information notified under Section 124 of the Weathertight Homes Resolution Services Act 2006

The Council has not been notified of any information under Section 124 of the Weathertight Homes Resolution Services Act 2006 relating to this property.

s44A (2)(f) Information relating to the use to which the land may be put and any conditions attached to that use

Purchasers or those intending to develop the land should satisfy themselves that the land is suitable for any intended use or future development proposal. In addition to any site specific limitations recorded below, general restrictions that apply across the region may be relevant to any development proposals on this property.

### Auckland Unitary Plan - Operative in Part (AUP:OP)

The Auckland Unitary Plan - Operative in part(AUP:OP) applies to this property and should be carefully reviewed and considered, as it may have implications for how this property can be developed and/or used. Those parts of the Auckland Unitary Plan that are operative replace the corresponding parts of legacy regional and district plans. However, certain parts of the AUP:OP are the subject of appeals and have not become operative. If a property is subject to an appeal this will be identified on the attached Unitary Plan Property Summary Report. Where this is the case, both the Auckland Unitary Plan Decisions version and the legacy regional and district plans will need to be considered.

The AUP:OP zones, controls, overlays, precincts, and designations that apply to this property are set out in the Property Summary Report, which is attached to this memorandum.

The AUP:OP can be viewed here: https://www.aucklandcouncil.govt.nz/unitaryplan

The legacy regional and district plans can be viewed here: https://www.aucklandcouncil.govt.nz/districtplans https://www.aucklandcouncil.govt.nz/regionalplans

The appeals to the AUP:OP can be viewed here: https://www.aucklandcouncil.govt.nz/unitaryplanappeals

### Auckland Council District Plan - Hauraki Gulf Islands Section (Operative 2013) (DP:HGI)

While the regional provisions in the AUP:OP apply to the Hauraki Gulf Islands, and are set out in the Property Summary Report attached to this memorandum, the AUP:OP does not contain any district provisions for the Hauraki Gulf Islands. If the Property Summary Report attached to this memorandum lists its zone as "Hauraki Gulf Islands", the district provisions that apply are in the Auckland Council District Plan Hauraki Gulf Islands Section (Operative 2013) (**DP:HGI**).

The relevant maps of the DP:HGI are attached to this memorandum, if applicable. The text of the DP:HGI can be found here:

https://www.aucklandcouncil.govt.nz/haurakigulfislands

### Plan Changes and Notices of Requirement

Changes to the AUP:OP and DP:HGI may be proposed from time to time. These proposed plan changes may relate to either the maps or the text of those plans. Any proposed changes to the AUP:OP relevant to this property will be listed as a modification in the Property Summary Report attached to this memorandum. However, proposed changes to the DP:HGI will not appear on the Property Summary report. That information can be found on the Auckland Council website.

Please refer to the AUP:OP for information on any proposed Plan Changes or see the Auckland Council modifications website at:

https://www.aucklandcouncil.govt.nz/unitaryplanmodifications

Information relating to any proposed Plan Changes to DP:HGI can be found here: <u>https://www.aucklandcouncil.govt.nz/haurakigulfislands</u>

From time to time a requiring authority, such as a Ministry of the Crown or a council controlled organisation, may notify Auckland Council that they require certain land to be designated for a certain purpose. If this property is the subject of such a notice of requirement, that notice may have implications for how this property can be developed or used from the date it is received by Council.

If this property is not on the Hauraki Gulf Islands, any notices of requirement applicable will be listed as a modification in the Property Summary Report attached to this memorandum.

If this property is on the Hauraki Gulf Islands, any notice of requirement will be available on the Auckland Council Website.

Information on all current notices of requirement can be found on the modifications page here: <u>https://www.aucklandcouncil.govt.nz/unitaryplanmodifications</u>

Copies of the appeals to the Auckland Unitary Plan can be viewed online at: <u>https://www.aucklandcouncil.govt.nz/unitaryplanappeals</u>

### Auckland Unitary Plan

Please note that the Auckland Unitary Plan (Operative in part) applies to this property. The Unitary Plan should be carefully reviewed and considered, as it may have implications for how this property can be developed or used. Parts of the Unitary Plan that are relevant to this property relating to zones, overlays, controls, designations and other restrictions are identified in the Property Summary Report attached to this LIM.

The Unitary Plan can be accessed at Council service centres and libraries and can be found on the following internet page:

http://www.aucklandcouncil.govt.nz/EN/planspoliciesprojects/plansstrategies/unitaryplan/Pages/home.aspx

## Information concerning Caveat, Bond, Encumbrance, Consent Notice and Covenant

For any information concerning Caveats, Bonds, Encumbrances, Consent Notices or Covenants, please refer to the Certificate of Title for this property.

# s44A(2)(g) Information regarding the land which has been notified to Council by another statutory organisation

No information has been notified to Council.

s44A(2)(h) Information regarding the land which has been notified to Council by any network utility operator pursuant to the Building Act 1991 or Building Act 2004

Underground Services and District Plan maps are attached.

Please note: Height restrictions apply where overhead power lines cross the site. Works near water services utilities may require approval. Works near high-pressure Gas, Oil or LPG pipelines create risk of damage and must first be approved. Please contact the relevant Utility provider in your area for further information.

Any escape of gas or liquid from the pipelines is potentially dangerous and requires immediate action as soon as discovered (Dial 111 and ask for the Fire Service).

## Attachments

As the placement of the building/s on the attached maps is based on aerial photography we cannot guarantee the accuracy. A formal survey will indicate the exact location of the boundaries.

- Auckland Unitary Plan Property Summary Report
- · Auckland Unitary Plan Operative in part Maps and Map Legend
- · Auckland Council District Plan Hauraki Gulf Islands Section (if applicable)
- · Underground Services & Utilities Map and Map Legend
- Special Land Features Map and Map Legend

Please note Map Legends have been created for use across the region and may contain features which were not captured by the previous legacy Councils; therefore the information may not be available for these maps. Please contact the Resource Management Planning Team in your area for further information on any features which may or may not appear on your map.

· As Built Drainage Plan : 1x Drainage Plan



## Auckland Unitary Plan Operative in part (15th November 2016) Property Summary Report

### Address

1/59 Marne Road Papakura Auckland 2110

## Legal Description

PRINCIPAL UNIT A AU3 AU4 DP 82509

## Appeals

### Modifications

Plan Changes - Plan Change 78 - Intensification - Multiple Layers - View PDF - Proposed - 18/08/2022

### Zones

Residential - Mixed Housing Urban Zone

Precinct

### Controls

Controls: Macroinvertebrate Community Index - Urban

## Overlays

### Designations

Designations: Airspace Restriction Designations - ID 200 - Ardmore Airport - Height Restrictions - Ardmore Airport Ltd

Auckland Unitary Plan - Operative in part

Map



#### DISCLAIMER:

This map/plan is illustrative only and all information should be in dependently verified on site before taking any action. Copyright Auckland Council. Land Parcel Boundary information from LINZ (Crown Copyright Reserved). Whilst due care has been taken, Auckland Council gives no warranty as to the accuracy and plan completeness of any information on this map/plan and accepts no liability for any error, omission or use of the information. Height datum: Auckland 1946.

### **Built Environment**

1/59 Marne Road Papakura Auckland 2110

PRINCIPAL UNIT A AU3 AU4 DP 82509

21 Scale @ A4 = 1:1,000 **Date Printed:** 10/03/2025





#### DISCLAIMER:

This map/plan is illustrative only and all information should be independently verified on site before taking any action. Copyright Auckland Council. Land Parcel Bo undary information from LIN2 (Crown Copyright Reserved). Whilst due care has been taken, Auckland Council gives no warranty as to the accuracy and plan completeness of any information on this map/plan and accepts no liability for any error, omission or use of the information. Height datum: Auckland 1946.

### Controls

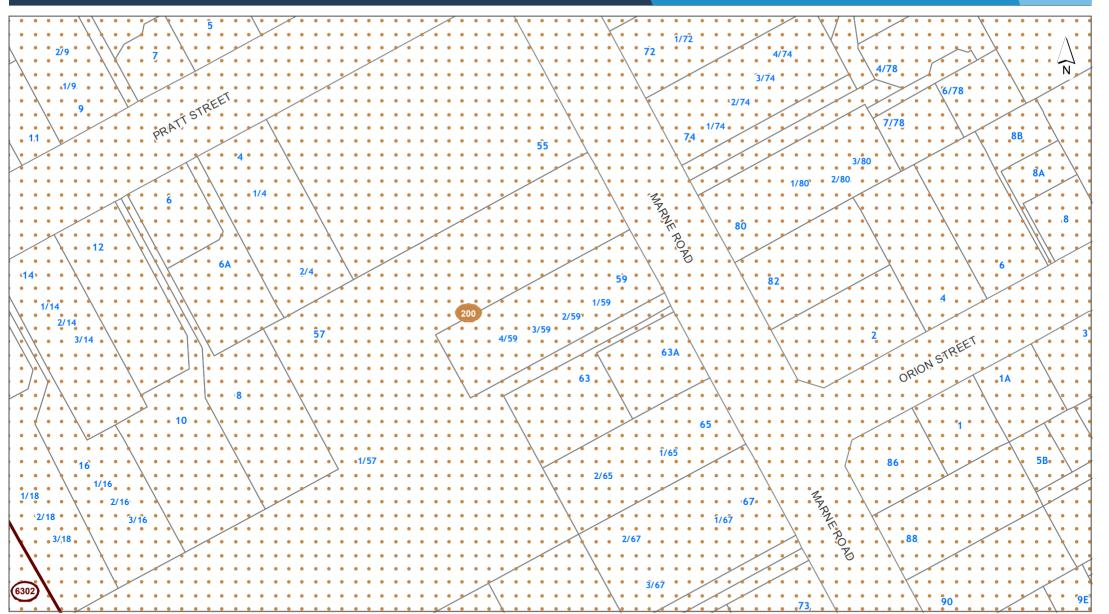
1/59 Marne Road Papakura Auckland 2110

PRINCIPAL UNIT A AU3 AU4 DP 82509

0 7 14 21 Meters Scale @ A4 = 1:1,000 Date Printed: 10/03/2025



Map



#### DISCLAIMER:

This map/plan is illustrative only and all information should be in dependently verified on site before taking any action. Copyright Auckand Council. Land Parcel Boundary information from LIN2 (Crown Copyright Reserved). Whilst due care has been taken, Auckland Council gives no warranty as to the accuracy and plan completeness of any information on this map/plan and accepts no lability for any error, omission or use of the information. Height datum: Auckland 1946.

### Designations

1/59 Marne Road Papakura Auckland 2110

PRINCIPAL UNIT A AU3 AU4 DP 82509

 
 7
 14
 21

 Meters

 Scale @ A4 = 1:1,000

 Date Printed: 10/03/2025



Auckland Unitary Plan - Operative in part



#### DISCLAIMER:

This map/plan is illustrative only and all information should be in dependently verified on site before taking any action. Copyright Auckland Council. Land Parcel Boundary information from LINZ (Crown Copyright Reserved). Whilst due care has been taken, Auckland Council gives no warranty as to the accuracy and plan completeness of any information on this map/plan and accepts no liability for any error, omission or use of the information. Height datum: Auckland 1946.

Historic Heritage and Special Character 1/59 Marne Road Papakura Auckland 2110

PRINCIPAL UNIT A AU3 AU4 DP 82509

14 21 Scale @ A4 = 1:1,000 **Date Printed:** 10/03/2025



Map

Auckland Unitary Plan - Operative in part

Map



#### DISCLAIMER:

This map/plan is illustrative only and all information should be in dependently verified on site before taking any action. Copyright Auckland Council. Land Parcel Boundary information from LINZ (Crown Copyright Reserved). Whilst due care has been taken, Auckland Council gives no warranty as to the accuracy and plan completeness of any information on this map/plan and accepts no liability for any error, omission or use of the information. Height datum: Auckland 1946.

### Infrastructure

1/59 Marne Road Papakura Auckland 2110

PRINCIPAL UNIT A AU3 AU4 DP 82509

21 Scale @ A4 = 1:1,000 **Date Printed:** 10/03/2025



Auckland Unitary Plan - Operative in part

Map



#### DISCLAIMER:

This map/plan is illustrative only and all information should be in dependently verified on site before taking any action. Copyright Auckland Council. Land Parcel Boundary information from LINZ (Crown Copyright Reserved). Whilst due care has been taken, Auckland Council gives no warranty as to the accuracy and plan completeness of any information on this map/plan and accepts no liability for any error, omission or use of the information. Height datum: Auckland 1946.

### Mana Whenua

1/59 Marne Road Papakura Auckland 2110

PRINCIPAL UNIT A AU3 AU4 DP 82509

21 Scale @ A4 = 1:1,000 **Date Printed:** 10/03/2025



Auckland Unitary Plan - Operative in part

Map



#### DISCLAIMER:

This map/plan is illustrative only and all information should be in dependently verified on site before taking any action. Copyright Auckland Council. Land Parcel Boundary information from LINZ (Crown Copyright Reserved). Whilst due care has been taken, Auckland Council gives no warranty as to the accuracy and plan completeness of any information on this map/plan and accepts no liability for any error, omission or use of the information. Height datum: Auckland 1946.

### Natural Heritage

1/59 Marne Road Papakura Auckland 2110

PRINCIPAL UNIT A AU3 AU4 DP 82509

21 Scale @ A4 = 1:1,000 **Date Printed:** 10/03/2025



Auckland Unitary Plan - Operative in part

Map



#### DISCLAIMER:

This map/plan is illustrative only and all information should be in dependently verified on site before taking any action. Copyright Auckland Council. Land Parcel Boundary information from LINZ (Crown Copyright Reserved). Whilst due care has been taken, Auckland Council gives no warranty as to the accuracy and plan completeness of any information on this map/plan and accepts no liability for any error, omission or use of the information. Height datum: Auckland 1946.

### **Natural Resources**

1/59 Marne Road Papakura Auckland 2110

PRINCIPAL UNIT A AU3 AU4 DP 82509

21 Scale @ A4 = 1:1,000 **Date Printed:** 10/03/2025



Auckland Unitary Plan - Operative in part

Map



### DISCLAIMER:

This map/plan is illustrative only and all information should be in dependently verified on site before taking any action. Copyright Auckland Council. Land Parcel Boundary information from LINZ (Crown Copyright Reserved). Whilst due care has been taken, Auckland Council gives no warranty as to the accuracy and plan completeness of any information on this map/plan and accepts no liability for any error, omission or use of the information. Height datum: Auckland 1946.

### Precincts

1/59 Marne Road Papakura Auckland 2110

PRINCIPAL UNIT A AU3 AU4 DP 82509

Scale @ A4 = 1:1,000 **Date Printed:** 10/03/2025



Auckland Unitary Plan - Operative in part



#### DISCLAIMER:

This map/plan is illustrative only and all information should be independently verified on site before taking any action. Copyright Auckland Council. Land Parcel Boundary information from LIN2 (Crown Copyright Reserved). Whilst due care has been taken, Auckland Council gives no warranty as to the accuracy and plan completeness of any information on this map/plan and accepts no liability for any error, omission or use of the information. Height datum: Auckland 1946. Zones and Rural Urban Boundary

1/59 Marne Road Papakura Auckland 2110

PRINCIPAL UNIT A AU3 AU4 DP 82509

0 7 14 21 Meters Scale @ A4 = 1:1,000 Date Printed: 10/03/2025



Map



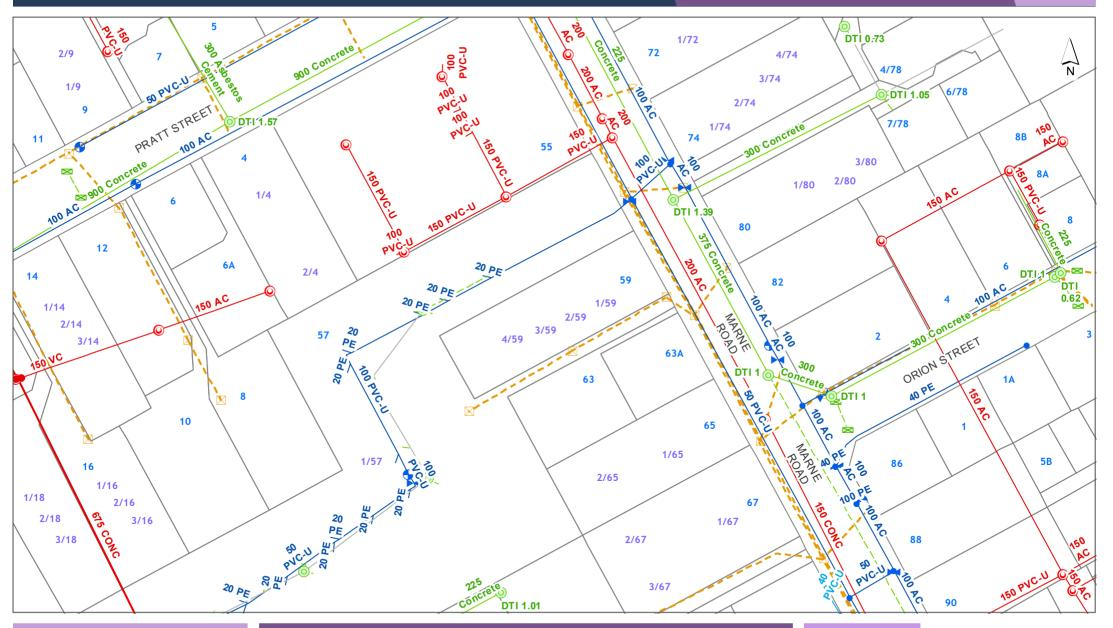


Rural Urban Boundary

Overlays				
Natural Resources Natural Heritage				
	Terrestrial [rp/dp]		Verified position of tree	
KXX	Marine 1 [rcp] — Significant Ecological Areas Overlay		Unverified position of tree — Notable Trees Overlay	
k××:	Marine 2 [rcp]	<u> </u>	Group of Trees	
www	Water Supply Management Areas Overlay [rp]	000	Outstanding Natural Features Overlay [rcp/dp]	
	Natural Stream Management Areas Overlay [rp]		Outstanding Natural Landscapes Overlay [rcp/dp]	
	High-Use Stream Management Areas Overlay [rp]		Outstanding Natural Character Overlay [rcp/dp]	
	Natural	ШШ	High Natural Character Overlay [rcp/dp]	
	Urban	V V	Viewshafts Regionally Significant Volcanic Viewshafts & Height Sensitive	
	High-Use Aquifer Management Areas Overlay [rp]	V V	Height Sensitive Areas Areas Overlay [rcp/dp]	
000	Quality-Sensitive Aquifer Management Areas Overlay [rp]		Regionally Significant Volcanic Viewshafts Overlay Contours [i]	
	Wetland Management Areas Overlay [rp]		Locally Significant Volcanic Viewshafts Overlay [rcp/dp]	
Infrastr			Locally Significant Volcanic Viewshafts Overlay Contours [i]	
	Airport Approach Surface Overlay		Modified — Ridgeline Protection Overlay	
	Aircraft Noise Overlay			
	City Centre Port Noise Overlay [rcp / dp]	0000	Local Public Views Overlay [rcp/dp] Extent of Overlay	
	Quarry Buffer Area Overlay		Subdivision Schedule Waitakere Ranges Hertage	
	· · _		Heritage & Special Character	
	National Grid Subdivision Corridor		Historic Heritage Overlay Place [rcp/dp]	
	National Grid Substation Corridor National Grid Yard Compromised Corridor Overlay		Historic Heritage Overlay Extent of Place [rcp/dp]	
	National Grid Yard Compromised Corridor Overlay National Grid Yard Uncompromised		Special Character Areas Overlay Residential and Business	
Mana	<b>_</b>		Auckland War Memorial Museum Viewshaft Overlay [rcp/dp]	
	Mana Whenua Sites & Places of Significance to Mana Whenua Overlay [rcp/dp] Auckland War Memorial Museum Viewshaft Overlay [rcp/dp]			
Built En	vironment		Stockade Hill Viewshaft Overlay – 8m height area	
	Identified Growth Corridor Overlay		Stockade Hill Viewshaft [i]	
	Cont	role		
_1_1_	Key Retail Frontage		_	
	_ Building Frontage		Hazardous Facilities Emergency Management Infrastructure Area Control	
• • • •	Adjacent to Level Crossings			
* * *	General Vehicle Access		Macroinvertebrate Community Index	
	Motorway Interchange Control		Flow 1 [rp]     Stormwater Management       Flow 2 [rp]     Area Control	
	Centre Fringe Office Control		Subdivision Variation Control	
	Height Variation Control		Indiagonaus Vegetation 740 7 hp.	
	Parking Variation Control		Indigenous Vegetation 749.7 ha Freshwater Wetland 14.6 ha Subdivision SEAs Control	
	Level Crossings With Sightlines Control		Surf Breaks [rcp]	
	Arterial Roads		Cable Protection Areas Control [rcp]	
//	Business Park Zone Office Control		Coastal Inundation 1 per cent AEP Plus 1m Control	
///			·	
	Desigr			
123	Designations	200	Airspace Restriction Designations	

Utilities and Underground Services

Map



#### DISCLAIMER:

This map/plan is illustrative only and all information should be independently verified on site before taking any action. Copyright Auckland Council. Land Parcel Bo undary information from LIN2 (Crown Copyright Reserved). Whilst due care has been taken, Auckland Council gives no warranty as to the accuracy and plan completeness of any information on this map/plan and accepts no liability for any error, omission or use of the information. Height datum: Auckland 1946. Underground Services Combined

1/59 Marne Road Papakura Auckland 2110

PRINCIPAL UNIT A AU3 AU4 DP 82509

0 7 14 2 Meters Scale @ A4 = 1:1,000 Date Printed: 10/03/2025



## Utilities and Underground Services


Legend

## Stormwater

Note: Unless otherwise specified in the text below, the *colour* of a Stormwater symbol is determined by the ownership or useage status, using the following colour scheme: **Public**, **Private** or **Abandoned** 



Watercourse



Wastewater		Utilitie	es
<ul> <li>Fitti</li> <li>Fitti</li> <li>Ope</li> <li>Oth</li> <li>Wat</li> <li>Mai</li> <li>Mai</li> <li>Mai</li> <li>Mai</li> <li>Ope</li> <li>Pip</li> <li>Loca</li> <li>Loca</li> <li>Vesti</li> <li>Loca</li> <li>Cope</li> <li>Trar</li> <li>(Op</li> <li>Trar</li> <li>(Op</li> <li>Trar</li> <li>(Op</li> <li>Trar</li> <li>(Aba</li> </ul>	ng (Operational) ng (Abandoned/ Not irational) er Fitting (Non iercare) nhole (Non Watercare) nhole (Operational) nhole (Abandoned/ Not irational) e (Non Watercare) al Pipe (Operational)	Utilitie	Franspower Site         Transpower Pylon         110 kv - Electricity         Transmission         220 kv - Electricity         Transmission         200 kv - Electricity         Transmission         400 kv - Electricity         Transmission         Aviation JetA1 Fuel Pipeline         Liquid Fuels Pipeline         (Marsden to Wiri)         Gas Transmission Pipeline         High-Pressure Gas Pipeline         Medium-Pressure Gas Pipeline         Indicative Steel Mill Slurry         Pipeline         Indicative Steel Mill Water         Pipeline         Fibre Optic Cable (ARTA)
Stru	mber icture (Non Watercare) np Station		Contour 0m Contour Interval

Legend updated: 28/05/2024



STREET

DR'A

3/80

ວໄຊດ

IMARME ROBO

63A

/65

2/65

## SK (

STREE

ÓRIÓNI

N

DISCLAIMER:

This map/plan is illustrative only and all information should be in dependently verified on site before taking any action. Copyright Au ckland Council. Land Parcel Boundary information from LINZ (Crown Copyright Reserved). Whilst due care has been taken, Auckland Council gives no warranty as to the accuracy and plan completeness of any information on this map/plan and accepts no lability for any error, omission or use of the information. Height datum: Auckland 1946.

2/16

### Hazards

1/59 Marne Road Papakura Auckland 2110

PRINCIPAL UNIT A AU3 AU4 DP 82509

 0
 6.5
 13
 19.5

 Meters
 Scale @ A4
 1:1,000

 Date Printed:
 10/03/2025



Special Land Features



#### DISCLAIMER:

This map/plan is illustrative only and all information should be in dependently verified on site before taking any action. Copyright Auckland Council. Land Parcel Boundary information from LINZ (Crown Copyright Reserved). Whilst due care has been taken, Auckland Council gives no warranty as to the accuracy and plan completeness of any information on this map/plan and accepts no liability for any error, omission or use of the information. Height datum: Auckland 1946.

Natural Hazards - Coastal Erosion ASCIE 1/59 Marne Road Papakura Auckland 2110

PRINCIPAL UNIT A AU3 AU4 DP 82509

Meters Scale @ A4 = 1:1,000 **Date Printed:** 10/03/2025



Special Land Features



#### DISCLAIMER:

This map/plan is illustrative only and all information should be in dependently verified on site before taking any action. Copyright Auckland Council. Land Parcel Boundary information from LINZ (Crown Copyright Reserved). Whilst due care has been taken, Auckland Council gives no warranty as to the accuracy and plan completeness of any information on this map/plan and accepts no liability for any error, omission or use of the information. Height datum: Auckland 1946.

Natural Hazards - Coastal Inundation

1/59 Marne Road Papakura Auckland 2110

PRINCIPAL UNIT A AU3 AU4 DP 82509

Meters Scale @ A4 = 1:1,000 **Date Printed:** 10/03/2025





#### DISCLAIMER:

This map/plan is illustrative only and all information should be independently verified on site before taking any action. Copyright Auckland Council. Land Parcel Boundary information from LINZ (Crown Copyright Reserved). Whilst due care has been taken, Auckland Council gives no warranty as to the accuracy and plan completeness of any information on this map/plan and accepts no lability for any error, omission or use of the information. Height datum: Auckland 1946.

Natural Hazards - Flooding

1/59 Marne Road Papakura Auckland 2110

PRINCIPAL UNIT A AU3 AU4 DP 82509

0 6.5 13 19.5 Meters Scale @ A4 = 1:1,000 Date Printed: 10/03/2025



**Special Land Features** 



#### DISCLAIMER:

This map/plan is illustrative only and all information should be in dependently verified on site before taking any action. Copyright Auckland Council. Land Parcel Boundary information from LINZ (Crown Copyright Reserved). Whilst due care has been taken, Auckland Council gives no warranty as to the accuracy and plan completeness of any information on this map/plan and accepts no liability for any error, omission or use of the information. Height datum: Auckland 1946.

### Natural Hazards - Sea Spray

1/59 Marne Road Papakura Auckland 2110

PRINCIPAL UNIT A AU3 AU4 DP 82509

Meters Scale @ A4 = 1:1,000 **Date Printed:** 10/03/2025



**Special Land Features** 



#### DISCLAIMER:

This map/plan is illustrative only and all information should be independently verified on site before taking any action. Copyright Auckland Council. Land Parcel Boundary information from LINZ (Crown Copyright Reserved). Whilst due care has been taken, Auckland Council gives no warranty as to the accuracy and plan completeness of any information on this map/plan and accepts no lability for any error, omission or use of the information. Height datum: Auckland 1946. Natural Hazards - Volcanic Cones

1/59 Marne Road Papakura Auckland 2110

PRINCIPAL UNIT A AU3 AU4 DP 82509

0 6.5 13 19.5 Meters Scale @ A4 = 1:1,000 Date Printed: 10/03/2025



Special Land Features



#### DISCLAIMER:

This map/plan is illustrative only and all information should be independently verified on site before taking any action. Copyright Auckland Council. Land Parcel Boundary information from LINZ (Crown Copyright Reserved). Whilst due care has been taken, Auckland Council gives no warranty as to the accuracy and plan completeness of any information on this map/plan and accepts no lability for any error, omission or use of the information. Height datum: Auckland 1946.

### Other

1/59 Marne Road Papakura Auckland 2110

PRINCIPAL UNIT A AU3 AU4 DP 82509

6.5 13 19.5 Meters Scale @ A4 = 1:1,000 Date Printed: 10/03/2025



#### **Special Land Features** Legend

## Hazards

### Soil Warning Area



- Advisory (Franklin District only)
- Contamination (Franklin District only)
- Frosion (Franklin District only)
- Hazardous Activities & Industries List (HAIL) (Franklin District only)
- Inundation (Franklin District only)
- Rainfall Event (Franklin District only)
- Slippage (Franklin District only)
- Subsidence (Franklin District only)
- Slippage / Subsidence / Erosion etc (Auckland City and Papakura District only)
- Uncertified Fill (Auckland City and Papakura District only)
- Organic Soil (Auckland City and Papakura District only)
- Filled / Weak Ground (Auckland City and Papakura Distrcit only)
- Refuse Tips Site / Weak Area (Auckland City and Papakura District only)
- Unstable / Suspected Ground (Auckland City and Papakura District only)
- Allochthon Waitemata (Rodney District only)
- Motatau Complex (Rodney District only)
- Puriri Mudstone (Rodney District only)
- Mahurangi Limestone (Rodney District only)
- Mangakahia Complex (Rodney District only)
- Hukerenui Mudstone (Rodney District only)
- Whangai Formation (Rodney District only)
- Tangihua Complex (Rodney District only)



Æ

within 150m of Northland Allochthon (Rodney District only)

## Hazards

### Soil Warning Area continued







within 150m of Soil B (Rodney District only) Soil A (Rodney District only)

Soil D (Rodney District only)

Soil C (Rodney District only)

within 150m of Soil D (Rodney District only)

Gas Main Pipeline



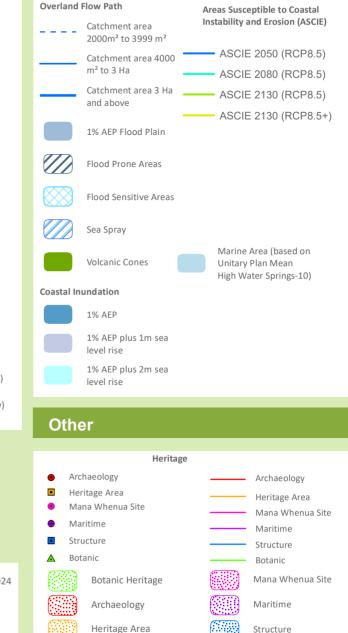
- Closed Landfill (Privately owned)
- Air Discharge (Franklin District only)
- - No Soakage (Franklin District only)
  - Indicative Steel Mill Slurry Line 20m Buffer (Franklin District only)
  - Indicative Steel Mill Water Line 20m Buffer (Franklin District only)

The information Council holds in relation to Special Land Features differs based on the area a property is located in. Those areas where information is held on a Special Land Feature is denoted in the legend above.

## Legend updated: 21/11/2024



Natural Hazards



NOTE:-For diainage work a scale plan in ink showing street dine, section of the lines of drains, inspection pipes, etc., must be s 121 21 21 21 21 21 21 21 21 21 21 21 21	on boundaries, buildings in 2 supplied. Supplied. Oran Conne Grannye Oran 200 built bounder Oran anger O. m. Bounder
	ola - 1 an Inviti I Bout I I
	1 9 47 1 1 29 1 2 1 4 9 4 1 PM T MOLA
2-79 75	
2-43 2 15 Free 10 10 10 10 10 10 10 10 10 10 10 10 10	